

EGYPTIAN ACADEMIC JOURNAL OF

# BIOLOGICAL SCIENCES ZOOLOGY



ISSN 2090-0759

WWW.EAJBS.EG.NET

Vol. 11 No. 3 (2019)

# Egypt. Acad. J. Biolog. Sci., 11(3): 129- 139 (2019)



# Egyptian Academic Journal of Biological Sciences B. Zoology ISSN: 2090 – 0759 www.eajbsz.journals.ekb.eg



Movement Patterns of the Black Kite (*Milvus migrans*) During Spring Migration over Rift Valley/Red Sea Flyway, Gulf of Suez, Egypt

# Saber A. Riad<sup>1\*</sup>; Mahmoud Al-Mongy<sup>2</sup> and El-Sayed I. Abdel-Halim<sup>3</sup>

1-Ecology Lab., Department of Zoology and Entomology, Faculty of Science, Al-Azhar University, Cairo, Egypt.

2-B.Sc. of Chemistry, Mansoura University.3-B. of Commerce, Zagazig University.

E.Mail: Saberiad60@azhar.edu.eg

#### **ARTICLE INFO**

Article History Received:25/10/2019 Accepted:8/12/2019

# Keywords:

Black kite, *Milvus* migrans,
Migratory soaring birds, Gulf of
Suez, South Sinai,
Egypt.

#### **ABSTRACT**

The aim of this study to follow up on the spring migration of the black kite (*Milvus migrans*) before crossing from the west bank of the Gulf of Suez opposite the South Sinai region, Egypt. Daily observations were carried out over the period 22 February - 12 May 2019, where 7,004 individuals (968 records) of BK were recorded. Most BK flight direction observed (46% NW and 17% SE) had a reversed direction of spring migration, which need to soar to gain height, and then return over and around the study area at higher altitudes to be able to cross the water barrier easily. The observed behavior of black kites is regularly shown in the study area despite long-term irregular weather conditions during the Spring, most of BK 66% were recorded during the prevailing northwardly wind. whereas, more than 43% of BK were recorded in low wind speeds, representing about 43% of all records, while less than 3% of birds recorded in high wind speeds, representing less than 6% of records.

#### INTRODUCTION

Egypt occupies the northeastern part of the African continent (Riad, 2019), it is of critical importance for the bird migration as it is located on the only land bridge between the Eurasian and African landmasses that links breeding grounds in Europe and Asia with wintering areas in Africa (Bergen 2007; Bergen 2013; CarlBro 2010).

The Gulf of Suez area lies at the heart of the Rift Valley / Red Sea Flyway and at its narrowest points that include several bottlenecks, which are internationally recognized as Important Bird and Biodiversity Areas (IBAs). These are Gebel El Zeit, Suez, Ain Sukhna and the Qaa' plain. The Important Bird Areas of Egypt, (Baha El Din, 1999), where each year millions of birds belonging to almost 200 species migrate from their breeding grounds in Eurasia to sub-Saharan Africa, where they spend the winter, returning in the following spring (Moreau 1972). These migrants face very harsh conditions as they cross large areas of unfavorable habitats, such as deserts and open seas, without the possibility of feeding or drinking. Most of the species, particularly smaller ones, perform direct and active flights, selecting the most direct route between the breeding and the wintering grounds.

**Citation**: Egypt. Acad. J. Biolog. Sci. (B. Zoology) Vol. 11(3)pp 129-139 (2019)

The black kite has a wide distribution in all the Palaearctic, Afro Malagasy, Indomalaya, and Australasian regions, but is absent in the New World (Nearctic and Neotropic). At least six subspecies are known (Cramp and Simmons, 1980). Among them, two live in Africa and are mostly residents or short-distance migrants. Milvus migrans aegyptius is found in the Nile Valley and on both coasts of the Red Sea with some individuals wintering in Sudan and coastal Kenya. Milvus migrans parasitus is widely distributed in sub-Saharan Africa, Comoros, and Madagascar and has strong intra-continental movements (Cramp and Simmons, 1980; Ferguson-Lees and Christie, 2001). The nominal subspecies is almost entirely migratory and is distributed in the Western Palaearctic and in some areas of Central Asia. Milvus migrans migrans (hereafter called black kite) is a widespread summer visitor in Europe, with a breeding population counting less than 100,000 pairs (Birdlife international, 2004). Its wintering grounds are located mostly in Africa, south of the Sahara Desert, but also in the Middle East (Shirihai et al., 2000; Ferguson-Lees and Christie, 2001); birds breeding in central-western Europe mostly overwinter in Western Africa (Cramp and Simmons, 1980; Meyburg and Meyburg, 2009).

Black kites are opportunistic predators; they can feed on "live animals from the size of a mosquito to a 1-kg adult rabbit and use all sources of carrion when available" (Tanferna *et al.*, 2013; 2012) exploiting concentrations of food that are spatially and temporally unpredictable (Viñuela 2000; Sergio 2003a; Cortés-Avizanda *et al.*, 2011). This species often breeds in loose colonies (Cramp and Simmons 1980), and it has been observed that juvenile and adult survival is higher for individuals born or living in high-density areas, at least in some populations (Forero *et al.*, 2002).

The flight behavior of this species during migration is halfway between broadwinged raptors like buzzards, eagles and vultures and relatively long-winged raptors like Circus species. For this reason, black kites tend to use soaring flight over land during migration to minimize energetic costs and concentrate at straits and isthmuses, but they are also able to cross large bodies of water using long powered flights (Zalles and Bildstein, 2000). Some research showed phenotypic plasticity of the species in response to climate change: climate warming seems to trigger earlier egg laying and a northward shift of the breeding and wintering ranges (Burton 1995; Sunyer and Viñuela 1996; Moss 1998; Sarà 2003a; Sergio 2003b; Sergio et al., 2007). Thus, several studies are available, but knowledge about the migratory routes and the connectivity with African wintering grounds is still incomplete (Panuccio et al., 2013). During the movements from Africa to Europe towards the breeding territories, an important flyway is located between the Nile Valley and the Red Sea in Egypt, and two watch sites are known along this route: Bûr Sâfaga, on the Red Sea Mountains, and Zait Bay, (Zalles and Bildstein, 2000; Hilgerloh, 2009). Numbers recorded at Suez are larger in spring than in autumn (Meininger and De Roder 1992; Zalles and Bildstein 2000). In the Middle East, the migration takes place mostly between the second half of March and the first days of April, with few birds observed outside this period. In some years, a second, smaller wave of migration has been observed at Eilat in late April. Until the end of March, aged Black Kites were mostly adults, but in late April and May 2nd calendar-year birds predominated (Shirihai et al., 2000).

In general, the black kite (*Melvus migrans*) uses three principal routes to the Mediterranean basin on the migration to Africa. The most important of which is across the Strait of Gibraltar, much less important is the eastern route across the Bosphorus throughout of Sinai and Egypt, the third principal migratory route crosses the Sicilian Channel, about 150 km wide, in the central Mediterranean, between Italy and Tunisia (Cramp and Simmons, 1980).

Wintering black kites are widely distributed in sub-Saharan Africa south to Cape Province except for dense forests (Ferguson-Lees and Christie 2001). Their density, however, appears not to be homogeneous since, in some areas, this species is a very scarce wintering bird (Thiollay, 2001; Seavy and Apodaca, 2002). Previous studies indicate Ethiopia as the main wintering area, while more recent ones show that it is the dominant species in winter in the Sahel raptor communities, suggesting that the European population of black kites winters in a narrow fringe in the western Sahelian regions (Cramp and Simmons 1980; Anadon et al., 2010). Another important wintering area of black kites in the Middle East, in particular in Palestine where in many areas it is the most common wintering raptor, with increasing numbers from the 1980s to the 1990s (Hula Valley and Western Negev) (Shirihai et al., 2000). The distribution of wintering black kites in the Middle East appears to be age-dependent: in the Hula Valley 40% of aged birds were adults and sub-adults and 60% were first- and secondwinter birds; on the other hand, in Western Negev (southern Palestine) the first- and second-winter birds made up 90% of the population (Alon and Shirihai, 1991).

This study aims to expand the knowledge of the migratory pattern of the black kite (Melvus migrans) in the Eastern Mediterranean route, by observing this type of species when flying through the Gulf of Suez in the Gabel Al-Zeit area Which is considered as the bottleneck for migratory soaring birds on the Rift Valley Road / Red Sea.

#### MATERIALS AND METHODS

#### Study area:

The study area is located on the western bank of the Gulf of Suez, the west of the port and town of Ras Shukeir and Ras Gharib, the nearest main cities are Hurghada (ca. 120 km to south-southeast), and Ras Ghareb (ca. 20 km to the north) (Fig. 1). The terrain is mostly flat, undulating on the eastern side (where minimum altitude above sea level is ca. 10 m), but increasingly rugged towards the west and northwest, where altitude reaches 300 m. Several low altitude hilly ridges (200-300 m) separate the study area from the Red Sea Mountain chain, where the most prominent mountain in the region, Gabel Gharib, stands at an altitude of 1,453 m about 20 km west of the study area.

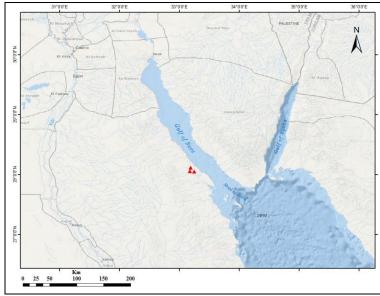


Fig. 1: Location of the study area in Gabel Al-Zayt, Egypt.

#### **Observation Techniques:**

Visual observations were conducted during daylight hours daily between February 22th and May 12th, 2019 covering all spring migration season. The standard methodology for bird census according to Scottish Natural Heritage guidance (SNH, 2010), and by following the methodology described in Scutherland (2006), bird monitoring was conducted through three fixed vantage points, observation posts strategically positioned to provide the best visual coverage of the bird movements, each vantage point almost complete coverage within 2500m view scope within the selected study area (Fig. 1). The survey covered all points watches for 8 hours/day, 7 days/weekly, from 7:30, am to 4:00 pm, with 30 minutes break between morning and evening sessions (11:30 – 12:00). Bird heights were recorded at time intervals with 15-seconds, weather conditions (wind direction & speed, temperature, cloud/mist, precipitation, and visibility) were recorded on hourly bases by one member of the team using IQS weather software. Professional birdwatching binocular, camera, bird identification filed guide, clipboards, recording (sheets & maps), compass and cell phone were providing the whole survey team.

# **Data Analysis:**

A total of 576 survey hours per each observation point (1728 observation hour for the whole study area) were conducted in the field during the survey period, generally 4 hours morning session and 4 in the evening. Usually, when the time allows, average counts from the closest observation point were recorded. The double-checking process was also conducted for the row data to exclude double counts from the data set for large and obvious double-counted flocks. Individual and small flocks of bird's double-counting proved to be difficult to eliminate, however, they form a small proportion of the dataset and does not substantially affect the main conclusion of the survey results. To simplify weather data, wind direction measurements were converted into eight main directions, and wind speed measurements were also converted into four main categories, Table 1.

Wind direction	Wind direction	Wind speed	Wind speed
(Degrees)	(Category)	(m/s)	(Category)
337.5-22.5	N (North)	Less than 5	C – Calm
22.5-67.5	NE (Northeast)	5 -10	L-Low
67.5-112.5	E (East)	10 – 15	M – Medium
112.5-157.5	SE (Southeast)	More than 15	H – High
157.5-202.5	S (South)		
202.5-247.5	SW (Southwest)		
247.5-292.5	W (West)		
292.5-337.5	NW (Northwest)		

**Table 1:** Wind direction and speed categories used in the data analysis.

#### **RESULTS**

During the field observation from February 22<sup>th</sup> to May 12<sup>th</sup>, 2019, a total of 7006 individuals (968 records) of the black kite (*Melvus migrans*) were recorded. Considering the maximum count birds recorded through the study area during 10 weeks of study (absolute minimum without duplication with the other observation points), the ninth week was the highest in individuals and records of BK (37%, 26%),

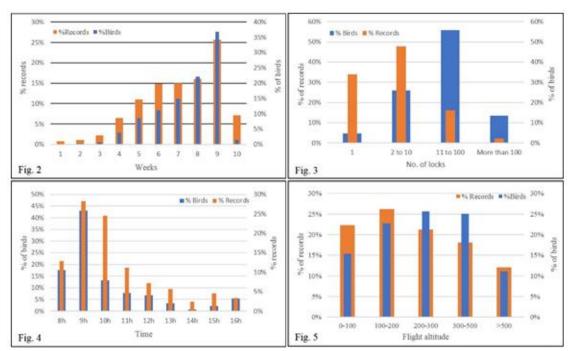
respectively (Fig. 2). In this study, most individuals were recorded for flock more than 11 individuals (56%) however, they comprise less than 16% of all records. On the other hand, the observations composed of 2-10 birds were recorded 26% form 48% of all records, and the individual observations only 5% of birds but were forming 43% of all records (Fig. 3). Migration activity was higher during morning hours for all the numbers of birds and records (Fig. 4).

The flight altitude of all recorded BK in the study area were classified into five classes (0-100, 100-200, 200 -300, 300-500 and < 500), the majority of the most BK was recorded in the altitudes above 100m and less than 500m, while was recorded less than 25% from records and 15% of bird numbers under 100m altitude (Fig. 5).

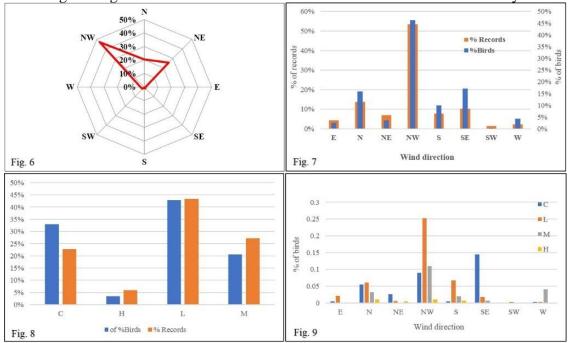
Fight direction of most BK revealed an expected northerly pattern (between northwest and the northeast quadrant). Interestingly, most records showed a north-western direction which is probably adopted to avoid direct headwinds, since the prevailing wind direction is straight from the north (Fig. 6).

# Flight Behavior and Weather Conditions:

Most of BK 66% were recorded during the prevailing northwardly wind. The difference between the number of records 74% and the number of birds 66% recorded during north wind is attributed to the recording of large flocks of birds. In contrast, the number of birds recorded southwest was 20% (Fig. 7). More than 43% of BK were recorded in low wind speeds, representing more than 43% of all records, while less than 3% of birds recorded in high wind speeds, representing less than 6% of records (Fig. 8). The proportion of recorded birds in different wind directions and speed classes to the overall recorded birds are presented in Figure (9), hence, to compare the proportion of birds recorded in different wind speeds to the overall birds recorded for each wind direction. The total field observation hours for each wind direction and speed class were considered, reveals that northwest low winds had the highest migration rate accounting for 25% of all recorded birds during the study period (Fig. 10). When relating the wind direction to a bird's flight direction, the relationships become more complicated and dependent on other environmental factors. Only one case showed about 10% of BK flying southeast opposite to north wind direction (Fig. 11). For the BK flying at the different altitudes, more than 30% of birds recorded during northward low winds, while, more than 10% of bird observation recorded during northward calm winds, on the other hand, more than 15% of bird observation recorded during southward calm winds (Figs. 12 &13).



**Plate 1: Fig. 2,** Relative seasonal distribution of individuals/records for all observation; **Fig. 3,** Relative frequency of individuals/records for numbers of flocks; **Fig. 4,** Relative daily distribution of individuals/records for all observation; **Fig. 5,** Percentage of flight altitudes of individuals/records for BK recorded in the study area



**Plate 2: Fig. 6,** Distribution of flight directions for all observation of BK; **Fig. 7,** Percentage of flight direction of individuals/ records for all observation; **Fig. 8,** Percentage of individuals/records of each wind speed; **Fig. 9,** Percentage flight at each wind direction at different wind speed classes for all observation.



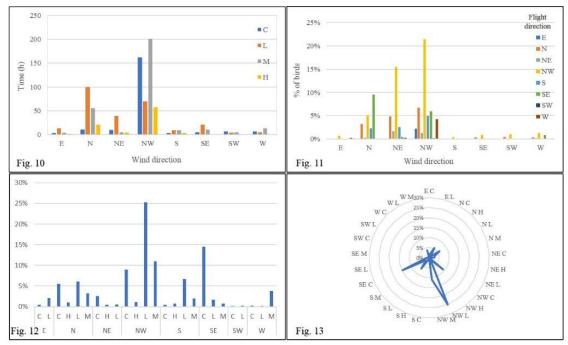


Plate 3: Fig. 10, Migration rate for different wind directions and speed classes; Fig. 11, Percentage of BK recorded in each wind/flight direction; Fig. 12, Percentage of BK recorded flying in different wind conditions; Fig. 13, Distribution of BK flight in different wind conditions.

#### **DISCUSSION**

The Black Kite is listed as Least Concern by the IUCN at the global level. Its population at the Rift Valley/Red Sea flyway is estimated to range between 164,788 and 221,206 individuals (STRIX, 2019). The number of birds recorded in the study area was 7,004 individuals, representing between 4.3% to 3.1% of the flyway. The study area is thus a site of international importance for this species, Nevertheless, it appears that the largest number of black kites across the Gulf of Suez by heading north and northwest along the corridor between the mountains and the Red Sea to cross into the Sinai is closer to Suez. Black kites are highly gregarious during migration and often formed flocks of several hundred birds and that reached up in the current study to 300 birds.

The number of birds recorded during the first three weeks and the last week of the monitoring season was very low, indicating that the migratory passage of this species was fully covered by the monitoring program. The number of birds started raising in mid-March, peaked from late March to late April and then decreased in the first week of May. As with most raptors, the daily passage of black kites was more intense during the morning, with peak passage from 9h to 11h, and decreased sharply during the afternoon, this phenology and hourly pattern of black kite migration was an agreement with (Shirihai et al., 2000; Panuccio et al., 2004).

The black kite was mostly recorded in the height classes above 100 m. The proportion of records at these altitudes totaled 25%. Nonetheless, there was a significant number of records at 0-100 m about 20%. Black kites tend to start passing in the study area early in the morning, and usually earlier than other raptors, when hot thermals are still weak and birds fly lower (STRIX, 2018; 2019).

The majority of black kites recorded in the early morning with NW & W winds (above 5m/s) were drafting with the wind toward the SE/S, soar to gain height, and then return over and around the study area at higher altitudes, generally heading to northwardly, in the less common southern winds, most of the black kites were observed flying very fast and at high altitudes when having medium winds, when having low winds they fly slower but with higher maneuverability.

The general flight pattern started to change in the last week of April, where black kites started to actively fly off earlier in the morning, especially in the hot days with low and calm winds, and migration activity started to decrease steeply in the evening session. Many black kites flying at altitudes less than 100 meters in groups indicate that it shows opportunistic feeding behaviour when they meet significant food resources during their migratory journey (Bahat, 1985; Giordano *et al.*, 1995; Shirihai *et al.*, 2000; Panuccio & Agostini, 2010 and Panuccio *et al.*, 2013).

Future studies should clarify the areas that the black kites fly near the current study area and that they use to cross the Suez Canal to South Sinai, as well as to explore the complex migration patterns of black kites that migrate through the Rift Valley/Red Sea Flyway.

### Acknowledgements

We would like to thank a group of ornithologists and bird watchers (Salem Abdul-Naeem, Ahmed Abdullah, Emad Abdullah and all members of the Bahnett studies center) who helped me to observe the migration and collect data for the study. Also, we thank the Egyptian New and Renewable Energy Authority (NREA) and Migratory Soaring Birds project in Egypt in partnership with UNDP / BirdLife International / the Egyptian Environmental Affairs Agency (AAEE), for their support me and facilitation of obstacles during the study.

#### **REFERENCES**

- Alon, D. and Shirihai, H. (1991): A survey of wintering raptors in Israel, 1987/88, pp. 46–52. In: Yekutiel D., Ed. Raptors in Israel: passage and wintering populations. Eilat, Israel: International Birdwatching Centre.
- Anadon, J. D.; Sanchez-Zapata, J. A.; Carrete, M.; Donazar, J. A. and Hiraldo, F. (2010): Large-Scale Human Effects On an arid African raptor community. Animal Conservation 13: 495–504.
- Baha El Din, S. M. (1999): The Important Bid Areas of Egypt. BirdLife International.
- Bahat, O. (1985): Hunting of termites by Black Kites while on migration in the Arava Region. Torgos 10: 89–92.
- Bergen, F. (2007): Ornithological Expert Opinion as part of the Feasibility Study for a large wind farm at Gulf of Zayt Report prepared for MVV DECON Gmbh. Durtmund.
- Bergen, F. and Fritz, G. B. R. (2013): Environmental and Social Impact Assessment for an Area of 300 km2 at the Gulf of Suez Non-Technical Summary. Prepared by the Joint Venture Lahmeyer International GmbH, Bad Vilbel, and Ecoda.
- BirdLife International, (2004): Birds in Europe: population estimates, trends and conservation status. BirdLife Conservation series No. 12. Cambridge: BirdLife International.Burton 1995;
- CarlBro, (2010): Bird migration study in El-Zayt, Egypt. Report from bird migration studies autumn 2008 and spring 2009. Report to Italgen Italcementi Group.
- Cortés-Avizanda, A.; Almaraz, P. C.; Arrete, M.; Sánchez-Zapata, J. A.; Delgado, A.; Hiraldo, F. and Onázar, J. A. (2011): Spatial heterogeneity in resource

- distribution promotes facultative sociality in two Trans-Saharan migratory birds. PLoS One 6 (6): e21016. doi:10.1371/journal.pone.0021016.t001.
- Cramp, S. and Simmons, K. E. L. (1980): The birds of the Western Palearctic, Vol. II. Oxford: Oxford University Press. Ferguson-Lees and Christie, 2001
- Forero, M. G.; Donázar, J. A. and Hiraldo, F. (2002): Causes and fitness consequences of natal dispersal in a population the Black Kites. Ecology 83 (3): 858–872.
- Giordano, A.; Hein, C.; Ricciardi, D.; Davani, S.; Bellomo, M. and Irrora, A. (1995): Primi dati sull'attività alimentari dei rapaci in transito sullo Stretto di Messina durante la migrazione primaverile (1984–1993), pp. 241–243. In: Pandolfi M. & Foschi U., Eds. Supplemento Ricerche Biologia della Selvaggina 22. Ozzano dell'Emilia: Istituto Nazionale per la Fauna Selvatica.
- Hassan, M. I.; Bream, A. S.; El-Shewy, D. A. and Riad, S. A. (2017): Variation of morphometric traits within populations of Ground beetles Anthia sexmaculata (Coleoptera: Carabidae) located in different ecogeographical regions in Egypt. Journal of Egyptian Society of Parasitology, 47(3): 673–680.
- Hassan, M. I.; Bream, A. S.; Younes, M. I.; El-Shewy, D. A.; Khalifa M. A. and Riad, S. A. (2017): Morphometric Comparison Between Western, Eastern Deserts and Sinai Populations of Mesostena angustata (Coleoptera: Tenebrionidae) in Egypt. Journal of Zoology, 67: 51–66.
- Hilgerloh, G. (2009): The desert at Zait Bay, Egypt: a bird migration bottleneck of global importance. Bird Conservation International 19: 338–352.
- Meininger, P. L. and Roder, F. E. (1992): The migration of birds of prey at Suez, spring 1990. Courser 3: 23-34. Meyburg and Meyburg, 2009
- Moreau, R. E. (1972): The Palearctic-African bird migration systems. London: Academic Press.
- Moss, S. (1998): Predictions of the effects of global climate change on Britain's birds. British Birds 91: 307-325.
- Panuccio, M. and Agostini, N. (2010): Timing, age classes and water crossing behaviour of Black Kites (Milvus migrans) during spring migration across the Central Mediterranean. Ring 32 (1-2): 55-61.
- Panuccio, M.; Agostini, N. and Barboutis C. (2013): Raptor migration in Greece: a review. Avocetta.
- Panuccio, M.; Agostini, N. and Massa, B. (2004): Spring raptor migration over Ustica, southern Italy. British Birds 97: 400-403.
- Riad, S. A. (2019): Morphometric comparison between different isolated populations of Ocnera sparsispina (Coleoptera: Tenebrionidae) in Egypt. Egypt. Academic Journal of Biological Science, (A. Entomology), Vol. 12(1) 89-99.
- Scottish Natural Heritage, (SNH) (2010): Survey methods for use in assessing the impacts of onshore windfarms on bird communities (revised December 2010). Available from: htt://www.snh.gov.uk/docs/C278917.pdf
- Scutherland, W. (2006): Ecological Census Techniques: A handbook. Cambridge University Press.
- Seavy, N. and Apodaca, C. H. (2002): Raptor abundance and habitat use in a highlydisturbed-forest landscape in western Uganda. Journal of Raptor Research 36 (1): 51-57.
- Sergio, F. (2003a): From individual behaviour to population pattern: weatherdependent foraging and breeding performance in black kites. Animal Behaviour 66: 1109-1117.

- Sergio, F. (2003b): Relationship between laying dates of black kites *Milvus migrans* and spring temperatures in Italy: rapid response to climate change? Journal of Avian Biology 34: 144–149.
- Sergio, F.; Las, J.; Forero, M. G.; Donázar, J. A. and Hiraldo, F. (2007): Sequential settlement and site dependence in a migratory raptor. Behavioral Ecology 18 (5): 811–821. doi: 10.1093/beheco/arm052.
- Shirihai, H.; Yosef, R.; Alon, D.; Kirwan, G. M. and Spaar, R. (2000): Raptor migration in Israel and the Middle East. Eilat, Israel: International Birdwatching Centre Eilat, IBRCE, IOC, SPNI.
- STRIX, (2018): Wind turbine shutdown on demand operations and bird migration monitoring in the Gabal el Zayt Wind Farm, Egypt. Unpublished report; Portugal.
- STRIX, (2019): Wind turbine shutdown on demand operations and bird migration monitoring in the KfW/Gabel el Zayt Wind Farm, Egypt. Unpublished report; Portugal.
- Sunyer, C. and Viñuela, J. (1996): Invernada de rapaces (O. Falconiformes) en España peninsular e islas baleares, pp. 361–370. In: Muntaner J. & Mayol J., Eds. Biologiá y Conservación de las Rapaces Mediterráneas. Madrid: Sociedad Española de Ornitología.
- Tanferna, A.; López-Jiménez, L.; Blas, J.; Hiraldo, F. and Ergio, F. (2012): Different location sampling frequencies by satellite tags yield different estimates of migration performance: pooling data require a common protocol. PLoS One 7 (11): e49659. doi: 10.1371/journal.pone.0049659.
- Tanferna, A.; López-Jiménez, L.; Blas, J.; Hiraldo, F. and Ergio, F. (2013): Habitat selection by Black kite breeders and floaters: implications for conservation management of raptor floaters. Biological Conservation 160: 1–9.
- Thiollay, J. M. (2001): Long-term changes of raptor populations in northern Cameroon. Journal of Raptor Research 35 (3): 173–186.
- Viñuela, J. (2000): Opposing selective pressures on hatching asynchrony: egg viability, brood reduction, and nestling growth. Behavioral Ecology and Sociobiology 48: 333–343.
- Zalles, J. and Bildstein, K. (2000): Raptor watch: a global directory of raptor migration sites. BirdLife Conservation series No. 9. Cambridge UK: Bird Life International.

#### **ARABIC SUMMARY**

نمط الحركة للحدأة السوداء (ميلفيس ميجرانس) أثناء هجرة الربيع عبر ممر البحر الأحمر/ الوادي المتصدع، خليج السويس، مصر

صابر رياض  $^1$ ؛ محمود المنجي  $^2$  والسيد عبد الحليم  $^3$  المعمل البيئة - قسم علم الحيوان والحشرات - كلية العلوم - جامعة الأزهر - القاهرة - مصر .  $^2$  بكالوريوس علوم كيمياء - جامعة المنصورة .  $^3$  بكالوريوس تجارة جامعة - الزقازيق .

تهدف هذه الدراسة إلى متابعة هجرة الربيع للحدأة السوداء (ميلفيس ميجرانس) قبل العبور من الضفة الغربية لخليج السويس في المنطقة المواجهة لجنوب سيناء ، مصر. تم إجراء رصد يومي على مدار الفترة من 22 فبراير إلى 12 مايو 2019 ، حيث تم تسجيل 7,004 طائر (968 تسجيل) من الحدأة السوداء. معظم الإتجاهات المرصودة كان لها اتجاه عكسي لهجرة الربيع (46٪ شمالاً و 17٪ جنوبًا) والتي تحتاج إليها لتحوم لزيادة الارتفاع، ثم تعود فوق منطقة الدراسة وحولها على ارتفاعات أعلى لتتمكن من عبور حاجز المياه بسهولة. يظهر السلوك المرصود للحدأة السوداء بانتظام في منطقة الدراسة على الرغم من الظروف الجوية غير المنتظمة طويلة المدى خلال فصل الربيع، قد تم تسجيل معظم الأعداد 66٪ خلال الرياح الشمالية السائدة. بينما تم تسجيل أكثر من 45٪ من أعداد الحدأة عندما كانت سرعات الرياح منخفضة، وهو ما يمثل حوالي 43٪ من جميع التسجيلات، في حين أن أقل من 3٪ من أعداد الحدأة السوداء كانت عند سرعات رياح عالية، ومثلت أقل من 6٪ من التسجيلات.